

Kenmerken dwarsprofielen oppervlaktewaterlichamen



Rijkswaterstaat
Ministerie van Infrastructuur en Milieu

RWS-dienst: Rijkswaterstaat Oost-Nederland
Waterlichaam: Boven-Rijn - Waal

Identificatie	Type dwarsprofiel	Breedte genormeerde vaarweg [m]	Maximale bodemhoogte(-bereik) genormeerde vaarweg [m NAP]	Opmerkingen
ON_BRWA_72	2	164.2	-0.4 tot 0.0	-
ON_BRWA_866	1	150.0	4.6	-
ON_BRWA_867a	2	70.0	4.5 tot 4.6	-
ON_BRWA_868	1	150.0	4.4	-
ON_BRWA_869	1	150.0	4.3	-
ON_BRWA_870	1	150.0	4.2	-
ON_BRWA_871	1	150.0	4.1	-
ON_BRWA_872	1	150.0	4.0	-
ON_BRWA_873	1	150.0	3.9	-
ON_BRWA_874	1	150.0	3.8	-
ON_BRWA_875	1	150.0	3.7	-
ON_BRWA_876	1	150.0	3.6	-
ON_BRWA_877	1	150.0	3.5	-
ON_BRWA_878	1	150.0	3.4	-
ON_BRWA_879	1	150.0	3.3	-
ON_BRWA_880	1	150.0	3.2	-
ON_BRWA_881	1	150.0	3.1	-
ON_BRWA_882	1	150.0	3.0	-
ON_BRWA_883	1	150.2	2.9	-
ON_BRWA_884	1	150.0	2.8	-
ON_BRWA_885	1	150.0	2.7	-
ON_BRWA_886	1	150.0	2.6	-
ON_BRWA_887b	2	111.3	3.0 tot 4.5	-
ON_BRWA_888	1	150.0	2.4	-
ON_BRWA_889	1	150.1	2.3	-
ON_BRWA_890	1	150.0	2.2	-
ON_BRWA_891	1	150.0	2.1	-
ON_BRWA_892	1	150.0	2.0	-
ON_BRWA_893	1	150.0	1.9	-
ON_BRWA_894	1	150.0	1.8	-
ON_BRWA_895	1	150.0	1.8	-
ON_BRWA_896	1	150.0	1.7	-
ON_BRWA_897	1	150.0	1.6	-

Kenmerken dwarsprofielen oppervlaktewaterlichamen



Rijkswaterstaat
Ministerie van Infrastructuur en Milieu

RWS-dienst: Rijkswaterstaat Oost-Nederland
Waterlichaam: Boven-Rijn - Waal

Identificatie	Type dwarsprofiel	Breedte genormeerde vaarweg [m]	Maximale bodemhoogte(-bereik) genormeerde vaarweg [m NAP]	Opmerkingen
ON_BRWA_898	1	150.0	1.5	-
ON_BRWA_899	1	150.0	1.4	-
ON_BRWA_900	1	150.0	1.3	-
ON_BRWA_901	1	150.0	1.2	-
ON_BRWA_902	1	150.0	1.1	-
ON_BRWA_903	1	150.0	1.0	-
ON_BRWA_904	1	150.0	0.9	-
ON_BRWA_905	1	150.0	0.8	-
ON_BRWA_906	1	150.0	0.6	-
ON_BRWA_907	1	150.0	0.5	-
ON_BRWA_908	1	150.0	0.4	-
ON_BRWA_909	1	150.0	0.3	-
ON_BRWA_910	1	150.0	0.2	-
ON_BRWA_911	1	150.0	0.1	-
ON_BRWA_912	1	150.0	-0.0	-
ON_BRWA_913	1	150.0	-0.1	-
ON_BRWA_914	1	150.0	-0.2	-
ON_BRWA_915	1	150.0	-0.3	-
ON_BRWA_916	1	150.0	-0.4	-
ON_BRWA_917	1	150.0	-0.5	-
ON_BRWA_918	1	150.0	-0.6	-
ON_BRWA_919	1	150.0	-0.7	-
ON_BRWA_920	1	150.0	-0.9	-
ON_BRWA_921	1	150.0	-1.0	-
ON_BRWA_922	1	150.0	-1.1	-
ON_BRWA_923	1	150.0	-1.2	-
ON_BRWA_924	1	150.0	-1.2	-
ON_BRWA_925	1	150.0	-1.5	-
ON_BRWA_926a	1	150.0	-1.5	-
ON_BRWA_926b	2	48.0	-1.4 tot -0.0	-
ON_BRWA_927	1	150.0	-1.7	-
ON_BRWA_928	1	150.0	-1.8	-
ON_BRWA_929	1	150.0	-1.9	-

Kenmerken dwarsprofielen oppervlaktewaterlichamen



Rijkswaterstaat
Ministerie van Infrastructuur en Milieu

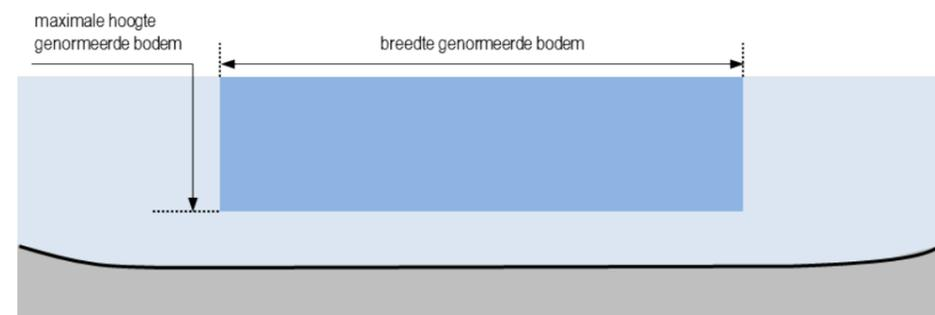
RWS-dienst: Rijkswaterstaat Oost-Nederland
Waterlichaam: Boven-Rijn - Waal

Identificatie	Type dwarsprofiel	Breedte genormeerde vaarweg [m]	Maximale bodemhoogte(-bereik) genormeerde vaarweg [m NAP]	Opmerkingen
ON_BRWA_930	1	150.0	-2.0	
ON_BRWA_931	1	150.0	-2.1	
ON_BRWA_932	1	150.0	-2.3	
ON_BRWA_933	1	150.0	-2.4	
ON_BRWA_934	1	150.0	-2.5	
ON_BRWA_935	1	150.0	-2.6	
ON_BRWA_936	1	152.5	-2.6	
ON_BRWA_937	1	155.0	-2.7	
ON_BRWA_938	1	157.5	-2.8	
ON_BRWA_939	1	160.0	-2.9	
ON_BRWA_940	1	162.5	-3.0	
ON_BRWA_941	1	165.0	-3.0	
ON_BRWA_942	1	167.5	-3.1	
ON_BRWA_943	1	170.0	-3.2	
ON_BRWA_944	1	172.5	-3.2	
ON_BRWA_945	1	175.0	-3.3	
ON_BRWA_946	1	177.5	-3.3	
ON_BRWA_947	1	180.0	-3.4	
ON_BRWA_948	1	182.5	-3.4	
ON_BRWA_949	1	185.0	-3.5	
ON_BRWA_950	1	187.5	-3.5	
ON_BRWA_951	1	190.0	-3.6	
ON_BRWA_952	1	192.5	-3.6	
ON_BRWA_T1	9	80.1	4.7	Toegangsgeul Lobith
ON_BRWA_T3	9	195.3	0.7	Toegangsgeul IJzendoorn
ON_BRWA_T5	9	194.4	-1.9	Toegangsgeul Haften

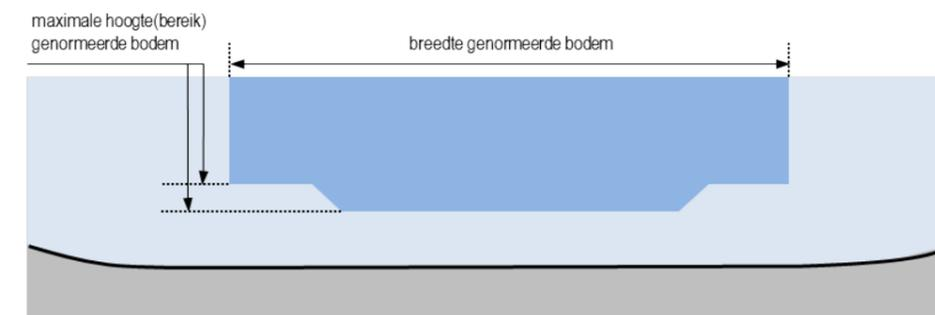


Overzicht dwarsprofieltypen oppervlaktewaterlichamen

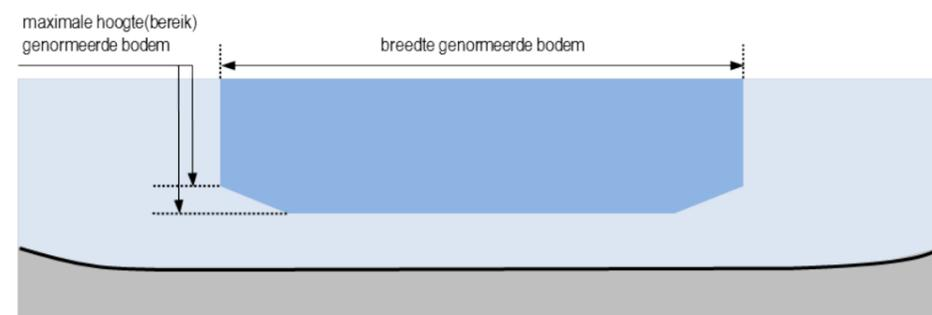
Dwarsprofieltype 1



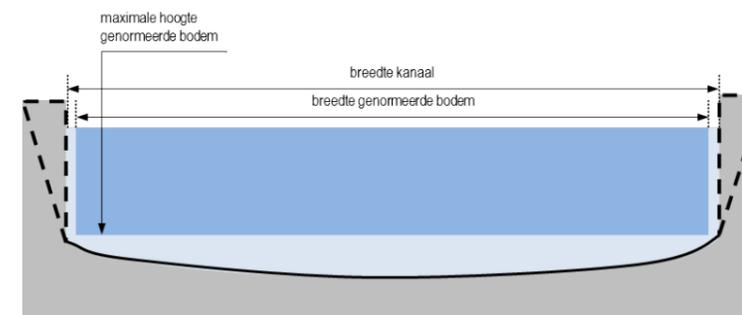
Dwarsprofieltype 3



Dwarsprofieltype 2



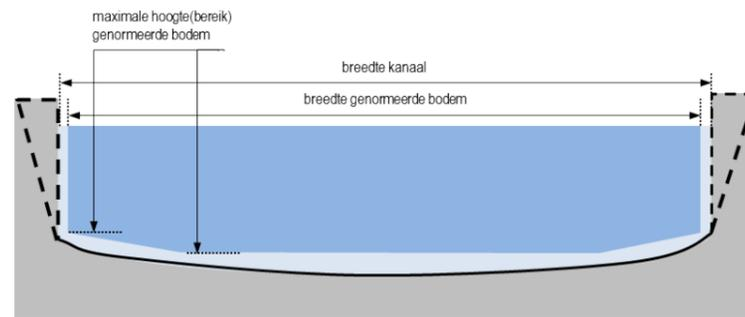
Dwarsprofieltype 4



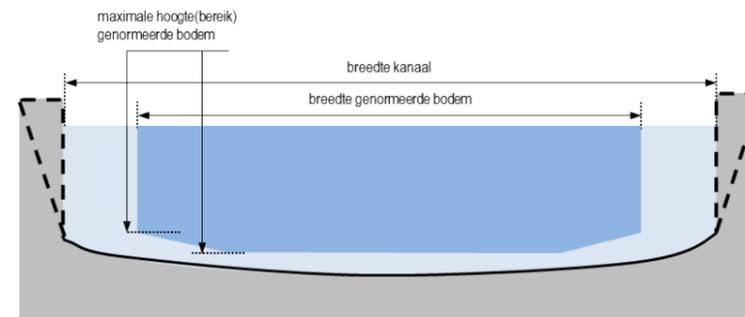


Overzicht dwarsprofieltypen oppervlaktewaterlichamen

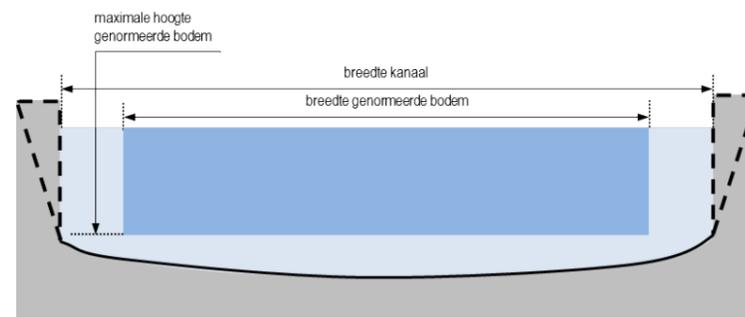
Dwarsprofieltype 5



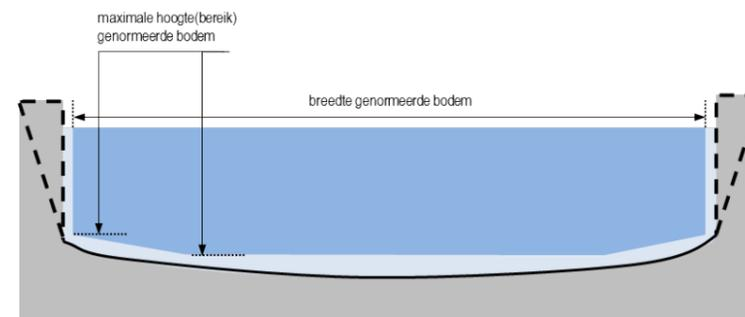
Dwarsprofieltype 7



Dwarsprofieltype 6



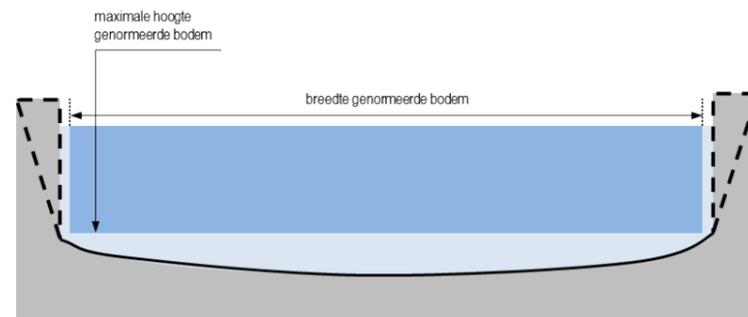
Dwarsprofieltype 8



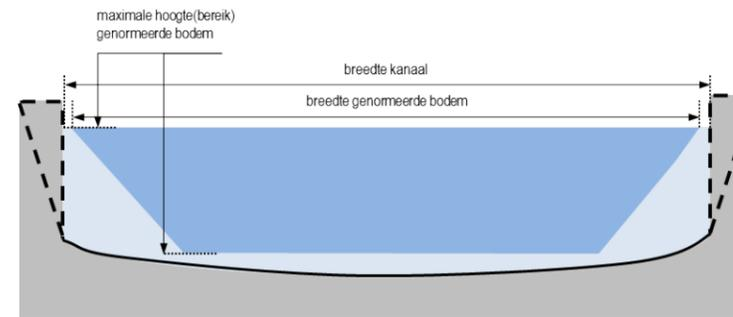


Overzicht dwarsprofieltypen oppervlaktewaterlichamen

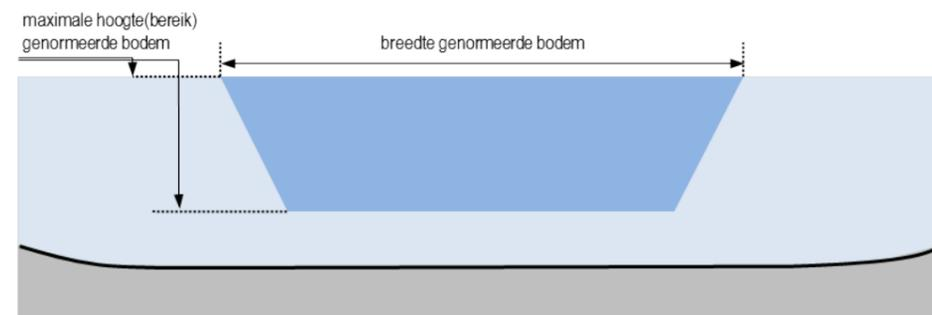
Dwarsprofieltype 9



Dwarsprofieltype 11



Dwarsprofieltype 10



Dwarsprofieltype 12

